#### PUTNAM COUNTY BOARD OF COMMISSIONERS



#### 117 Putnam Drive, Suite A ◊ Eatonton, GA 31024

#### Agenda

#### Friday, February 3, 2023 ♦ 9:00 AM

<u>Putnam County Administration Building – Room 203</u>

#### **Opening**

- 1. Welcome Call to Order
- 2. Approval of Agenda
- 3. Invocation
- 4. Pledge of Allegiance (JW)

#### **Code of Ordinances Public Hearing**

5. Proposed adoption of changes to the Putnam County Code of Ordinances - Chapter 2 (Administration)

#### **Regular Business Meeting**

- 6. Public Comments
- 7. Consent Agenda
  - a. Approval of Minutes January 17, 2023 Regular Meeting (staff-CC)
  - b. Approval of Minutes January 17, 2023 Executive Session (staff-CC)
  - c. Approval of 2023 Alcohol Licenses (staff-CC)
  - d. Approval of Final Plat Application and Plans for Plantation Pines Phase 3 (staff-P&D)
- 8. Presentation of 2022 Audit Report
- 9. Presentation of Chamber of Commerce Annual Report
- 10. Approval of 2023 Contract with Eatonton-Putnam Chamber of Commerce (staff-CC)
- 11. Request by AT&T for a Right-of-Way Permit for Greensboro Road and Loch Way (staff-PW)
- 12. Request by Tyrone Turner for a Right-of-Way Permit for 143 Napier Road (staff-PW)
- 13. Request by Charter Spectrum for a Right-of-Way Permit for Parks Mill Road (staff-PW)
- 14. Discussion and possible action concerning GDOT Highway 44 Project (BS)
- 15. Discussion and possible action concerning Jet Ski Rentals at Oconee Springs Park (BS)

#### Reports/Announcements

- 16. County Manager Report
- 17. County Attorney Report
- 18. Commissioner Announcements

#### **Executive Session**

- 19. Enter Executive Session as allowed by O.C.G.A. 50-14-4 for Personnel, Litigation, or Real Estate
- 20. Reopen meeting following Executive Session
- 21. Execute Affidavit concerning the subject matter of the closed portion of the meeting
- 22. Action, if any, resulting from the Executive Session

#### Closing

23. Adjournment

The Board of Commissioners reserves the right to continue the meeting to another time and place in the event the number of people in attendance at the meeting, including the Board of Commissioners, staff, and members of the public exceeds the legal limits. The meeting cannot be closed to the public except by a majority vote of a quorum present for the meeting. The board can vote to go into an executive session on a legally exempt matter during a public meeting even if not advertised or listed on the agenda. Individuals with disabilities who require certain accommodations in order to allow them to observe and/or participate in this meeting, or who have questions regarding the accessibility of the meeting or the facilities are required to contact the ADA Compliance Officer, at least three business days in advance of the meeting at 706-485-2776 to allow the County to make reasonable accommodations for those persons.

#### File Attachments for Item:

5. Proposed adoption of changes to the Putnam County Code of Ordinances - Chapter 2 (Administration)

#### **EXPLANATION OF DOCUMENTS:**

### Red language equals added text.

Struck through language equals deleted text.

# Chapter 2 – ADMINISTRATION

#### Sec. 2-46. Regular meetings.

Regular meetings of the board of commissioners shall be held at 9:00 10:00 a.m. on the first Friday of each month and at 6:30 6:00 p.m. on the third Tuesday of each month. The regular meeting place will be the Putnam County Administration Building, at 117 Putnam Drive, Room 203 or such facility as established by the board of commissioners. Any change in meeting place will be advertised as required by law. A notice containing the foregoing information shall be posted and maintained in a conspicuous place available to the general public at the regular meeting place of the board. Meeting agenda will be posted 24 hours in advance.

(Ord. of 4-5-2002, § 1.15; Amend. of 11-6-2009(1); Amend. of 8-17-2010; Amend. of 6-19-2012)

State law reference(s)—Similar provisions, O.C.G.A. § 50-14-1(d).

#### **EXPLANATION OF DOCUMENTS:**

#### Red language equals added text.

Struck through language equals deleted text.

## Chapter 2 – ADMINISTRATION

#### Sec. 2-42. Public participation.

Public participation in meetings of the board of commissioners shall be permitted in accordance with the provisions of this section.

- (a) Public comments. The board may allow public comments on agenda items and any non-agenda items, except personnel. Individuals desiring to address the board of commissioners are required to sign in prior to the commencement of the meeting or public hearing. Such comments by any one person should not exceed three minutes. The chairperson shall have the right at any time to stop all public comments, when, in the chairperson's discretion, such input violates the provisions of this section. In addition, or as an alternative to speaking, written materials may be submitted to the board. While the chairperson may recognize Board members or staff during public comment, there is no obligation to respond to or address comments made by members of the public.
- (b) Decorum. Members of the public shall not make inappropriate or offensive comments at a board meeting and are expected to comply with the rules of decorum that are established for commissioners. Individuals violating any rules of the board may be ruled out of order by the chairperson or on a point of order made by a commissioner. The chairperson will rule on the point of order. An individual violating the rules of decorum may be removed from the meeting at the direction of the chairperson.
- (c) Public hearings. The board may schedule public hearings for the purpose of soliciting public comment on any subject of interest to the board. Hearings may be held immediately prior to, during or following a meeting of the board or at such other places and times as the board may determine. The rules of public participation described in subsection (a) above shall apply at any public hearing. Hearings on zoning decisions shall be governed in accordance with the zoning policies and procedures of the county.

(Ord. of 4-5-2002, § 1.12; Amend. of 11-6-2009(1); Amend. of 6-19-2012)

Created: 2022-09-21 09:40:28 [EST]

#### File Attachments for Item:

- 7. Consent Agenda
- a. Approval of Minutes January 17, 2023 Regular Meeting (staff-CC)
- b. Approval of Minutes January 17, 2023 Executive Session (staff-CC)
- c. Approval of 2023 Alcohol Licenses (staff-CC)
- d. Approval of Final Plat Application and Plans for Plantation Pines Phase 3 (staff-P&D)

#### PUTNAM COUNTY BOARD OF COMMISSIONERS



## 117 Putnam Drive, Suite A ◊ Eatonton, GA 31024

#### **Minutes**

#### Tuesday, January 17, 2023 ◊ 6:30 PM

Putnam County Administration Building – Room 203

The Putnam County Board of Commissioners met on Tuesday, January 17, 2023 at approximately 6:30 PM in the Putnam County Administration Building, 117 Putnam Drive, Room 203, Eatonton, Georgia.

#### **PRESENT**

Chairman Bill Sharp Commissioner Gary McElhenney Commissioner Daniel Brown Commissioner Alan Foster Commissioner Jeff Wooten

#### STAFF PRESENT

County Attorney Barry Fleming County Manager Paul Van Haute County Clerk Lynn Butterworth

#### **Opening**

1. Welcome - Call to Ord	er
--------------------------	----

Chairman Sharp called the meeting to order at approximately 6:30 p.m. (Copy of agenda made a part of the minutes on minute book page .)

$\sim$	A 1	C A 1
• •	A nnroval	of Agenda
<i>_</i> -		OI AZCIIGA

Coroner Hollis Harrison requested to add an item to the agenda to approve the purchase of a new coroner van. He submitted a handout and advised that his current vehicles are old and having mechanical issues leaving him with nothing safe to transport bodies to the Atlanta crime lab. He also requested two new cots.

Attorney Fleming read the rules for adding items to the agenda.

Motion to add the coroner's request for discussion.

Motion made by Commissioner Brown, Seconded by Commissioner Wooten. Voting Yea: Commissioner McElhenney, Commissioner Brown, Commissioner Foster, Commissioner Wooten

Draft Minutes	Page <b>1</b> of <b>5</b>	
January 17, 2023		

Chairman Sharp noted that this item will be added to the agenda as item 9.5.

Motion to approve the Agenda as amended.

Motion by Commissioner Wooten, Seconded by Commissioner McElhenney.

Voting Yea: Commissioner McElhenney, Commissioner Brown, Commissioner Foster, Commissioner Wooten

3. Invocation

Attorney Fleming gave the invocation.

4. Pledge of Allegiance (AF)

Commissioner Foster led the Pledge of Allegiance.

#### **Regular Business Meeting**

5. Public Comments

None

- 6. Consent Agenda
  - a. Approval of Minutes January 6, 2023 Regular Meeting (staff-CC)
  - b. Approval of Minutes January 6, 2023 Executive Session (staff-CC)
  - c. Approval of 2023 Alcohol Licenses (staff-CC)

Motion to approve the Consent Agenda.

Motion made by Commissioner McElhenney, Seconded by Commissioner Wooten.

Voting Yea: Commissioner McElhenney, Commissioner Brown, Commissioner Foster, Commissioner Wooten

(Copies of alcohol licenses made a part of the minutes on minute book pages _	to
.)	

7. Request by AT&T for a Right-of-Way Permit for Pea Ridge Road and MLK Jr Drive (staff-PW)

County Manager Van Haute and Public Works Foreman Frazier advised that AT&T wants to bore under Pea Ridge Road and expressed concern due to the new paving.

Motion to approve the request by AT&T for a Right-of-Way Permit for Pea Ridge Road and MLK Jr Drive.

Motion made by Commissioner Wooten, Seconded by Commissioner Foster.

Voting Yea: Commissioner McElhenney, Commissioner Brown, Commissioner Foster, Commissioner Wooten

(Copy of permit made a part of the minutes on minute book page \_\_\_\_\_\_.)

Draft Minutes	Page 2 of 5	
January 17, 2023		

8. Discussion and possible action regarding the LMIG project(s) for 2023 (staff-CM) County Manager Van Haute presented a list of road priorities from each district and advised that the total requests equal approximately \$2,000,000 but the available funds is only \$742,252.72. Commissioner Foster agreed to remove New Phoenix Road and Long Shoals Avenue due to the limited funding.

Commissioner Brown agreed to remove Little Circle.

Commissioner Wooten agreed to change Dennis Station Road from two miles to one mile. County Manager Van Haute recalculated the remaining requests at approximately \$925,000.00 and advised that the excess could be funded from TSPLOST.

Motion to approve the 2023 GDOT LMIG projects as follows: Sammons Parkway (0.7 miles); Dennis Station Road (1 mile); Little Road and Clarks Fork Road (Booger Bear) intersection (0.3 miles); Clarks Fork Road (Booger Bear) (0.7 miles); Old Phoenix Road (1 mile) at an estimated cost of \$925,000.00.

Motion made by Commissioner Brown, Seconded by Commissioner Foster.

Voting Yea: Commissioner McElhenney, Commissioner Brown, Commissioner Foster, Commissioner Wooten

(Copy of documents	made a part of the minu	tes on minute book pa	ges to
.)			

#### 9. Approval of County Manager Contract (staff-CM)

Attorney Fleming advised that the County Manager's contract was discussed at the last meeting and the proposed terms were put into a new contract that is included in the meeting package.

Motion to approve the County Manager Contract as presented.

Motion made by Commissioner McElhenney, Seconded by Commissioner Wooten.

Voting Yea: Commissioner McElhenney, Commissioner Brown, Commissioner Foster, Commissioner Wooten

(Copy of contract made a part of the minutes on minute book pages	to
)	

9.5 Request from the Coroner to purchase a new van and two new cots

Coroner Harrison restated his request and answered questions from the board.

Commissioner Brown advised that a repurposed ambulance could be coming his way as soon as EMS gets a new one.

Commissioner Foster suggested looking for a used cargo van.

Commissioner McElhenney advised that removal services are available to take bodies to the Atlanta crime lab for approximately \$300-400 and that could be an option instead of purchasing another vehicle.

Motion to request staff to look into a used cargo van for the coroner.

Motion made by Commissioner Foster, Seconded by Commissioner McElhenney.

**Voting Yea: Commissioner McElhenney, Commissioner Brown, Commissioner Foster, Commissioner Wooten** 

#### **Reports/Announcements**

10. County Manager Report

County Manager Van Haute had no report but thanked the board for renewing his contract.

Draft Minutes	Page <b>3</b> of <b>5</b>	
January 17, 2023		

#### 11. County Attorney Report

No report.

#### 12. Commissioner Announcements

Commissioner McElhenney: thanked the county departments for what they do and said a lot of work goes on behind the scenes and he appreciates the efforts.

Commissioner Brown: none

Commissioner Foster: none

Commissioner Wooten: advised that he attended his first Sinclair Water Authority board meeting and realized just how close we were to being out of water. He thanked the people who got out in cold weather night and day to fix things; especially SWA, EPWSA, and Public works employees.

Chairman Sharp: thanked everyone for their prayers while he was in the hospital for a few days.

#### **Executive Session**

13. Enter Executive Session as allowed by O.C.G.A. 50-14-4 for Personnel, Litigation, or Real Estate

Motion to enter Executive Session as allowed by O.C.G.A. 50-14-4 for Real Estate. Motion made by Commissioner Wooten, Seconded by Commissioner Brown. Voting Yea: Commissioner McElhenney, Commissioner Brown, Commissioner Foster, Commissioner Wooten

Meeting closed at approximately 7:31 p.m.

14. Reopen meeting following Executive Session

Motion to reopen the meeting.

Motion made by Commissioner Brown, Seconded by Commissioner Wooten.

Voting Yea: Commissioner McElhenney, Commissioner Brown, Commissioner Foster, Commissioner Wooten

Meeting reconvened at approximately 8:36 p.m.

Draft Minutes	Page <b>4</b> of <b>5</b>	
January 17, 2023		

15. Execute Affidavit concerning the subject matter of the closed portion of the meeting Attorney Fleming advised that one real estate matter was discussed with no final action.

Motion to authorize the Chairman to sign the Affidavit concerning the subject matter of the closed portion of the meeting.

Motion made by Commissioner Foster, Seconded by Commissioner McElhenney. Voting Yea: Commissioner McElhenney, Commissioner Brown, Commissioner Foster, Commissioner Wooten

(Copy of affidavit made a part of the minutes on minute book page \_\_\_\_\_\_.)

16. Action, if any, resulting from the Executive Session No action was taken.

#### **Closing**

17. Adjournment

Motion to adjourn the meeting.

Motion made by Commissioner McElhenney, Seconded by Commissioner Wooten.

Voting Yea: Commissioner McElhenney, Commissioner Brown, Commissioner Wooten

**Voting Nay: Commissioner Foster** 

Meeting adjourned at approximately 8:38 p.m.

ATTEST:

Lynn Butterworth County Clerk B. W. "Bill" Sharp Chairman

Draft Minutes	Page <b>5</b> of <b>5</b>	
January 17, 2023		

### PUTNAM COUNTY BOARD OF COMMISSIONERS



Office of the County Clerk
117 Putnam Drive, Suite A & Eatonton, GA 31024
706-485-5826 (main office) & 706-485-1877 (direct line) & 706-923-2345 (fax)
lbutterworth@putnamcountyga.us & www.putnamcountyga.us

The draft minutes of the January 17, 2023 Executive Session are available for Commissioner review in the Clerk's office.

#### PUTNAM COUNTY BOARD OF COMMISSIONERS



Office of the County Clerk
117 Putnam Drive, Suite A & Eatonton, GA 31024
706-485-5826 (main office) & 706-485-1877 (direct line) & 706-923-2345 (fax)

lbutterworth@putnamcountyga.us & www.putnamcountyga.us

## Approval of 2023 Alcohol Licenses

The following alcohol license applications (which are available for review in the County Clerk's office) have been approved by the Sheriff, Fire Marshal and/or Building Inspector, and Tax Commissioner and are ready for BOC approval:

Individual Name	Business Name	Address	License Type
Scott Giacomelli	The Grill at Crooked Creek Marina	208 Crooked Creek Drive	Retail Beer/Wine & Beer/Wine/Liquor Pouring

To: Putnam County Board of Commissioners

From: Lisa Jackson, Planning Director

Date: January 30, 2023

Subj: Plantation Pines Phase 3 Final Plat Approval

The general purpose and intent of this phase 3 preliminary plat is to create three lots from the remaining undeveloped acreage within the Plantation Pines Business Park subdivision. The three new lots will have frontage on the existing Putnam-County-owned Greenway Drive and on the Greenway Drive cul-de-sac. The existing cul-de-sac is currently located within an easement held by Putnam County but it will be dedicated in fee simple to Putnam County as a part of this phase of development.

The developer and property owner, Jim Jenkins, will be responsible for bringing the pavement specification of the existing cul-de-sac up to the Putnam County roadway standard prior to submittal of a final plat for approval. The smallest of the proposed lots is 2.42 acres and the largest is 26.28 acres. A potable water main owned and operated by the Putnam County Water Authority currently is located on Greenway Drive and extends through proposed Lot 9, connecting to another Putnam County Water Authority line and forming a loop for improvement of flowrate and water quality. Individual onsite sewage management systems are proposed to serve the new lots. The minimum heated floor area for the current 1-M zoning is 15,000 square feet per acre. Maximum impervious surface will not exceed 35%. Other development specifications will follow Putnam County regulations as shown on the submitted plat and future construction documents to be approved by Putnam County prior to start of construction.

Sincerely,

Jordan Engineering, Inc.

Hollie Hall, RLS



# **PUTNAM COUNTY PLANNING & DEVELOPMENT**

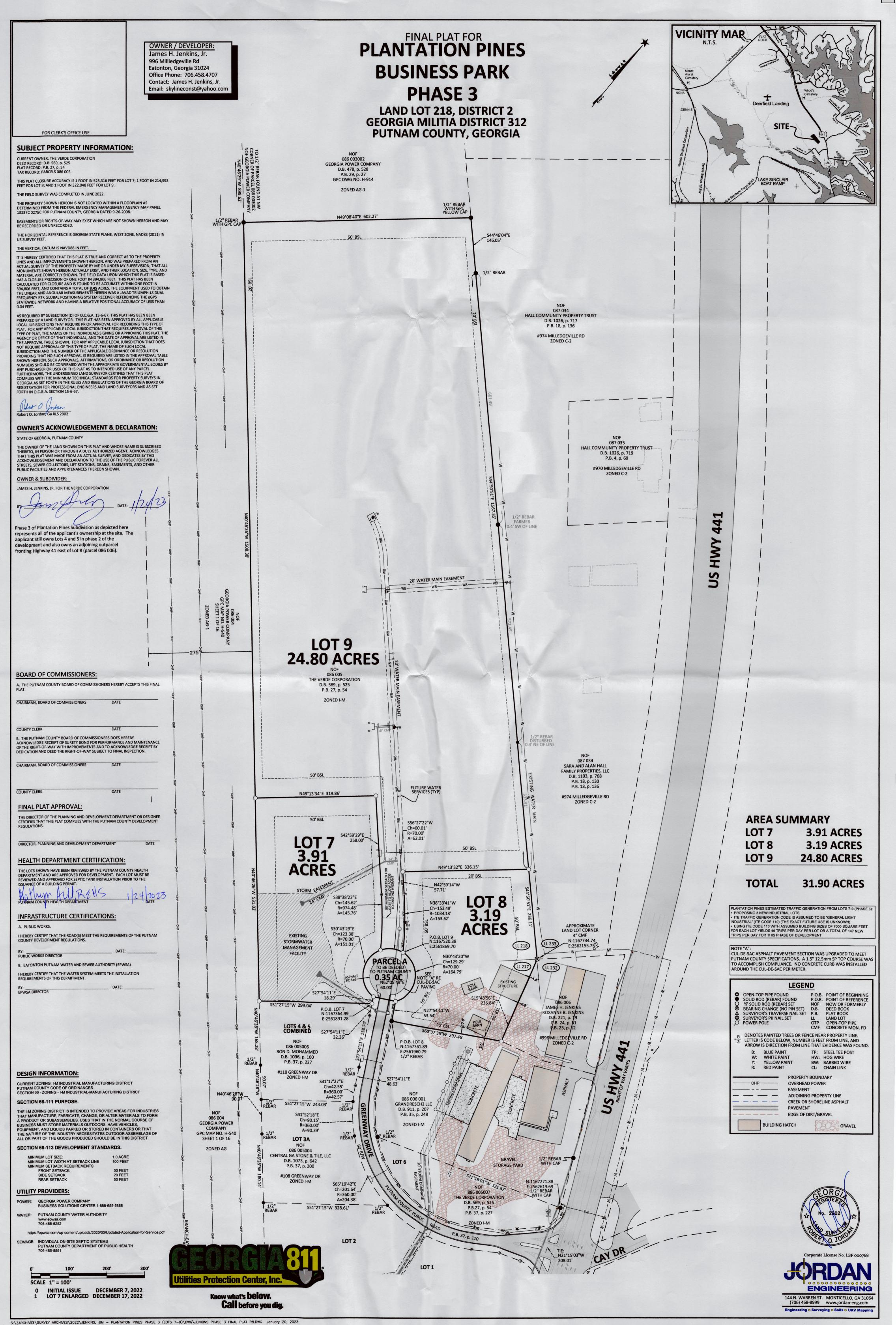
117 Putnam Drive, Suite B & Eatonton, GA 31024

Tel: 706-485-2776 ◊ 706-485-0552 fax ◊ www.putnamcountyga.us

Plan-2023-01408

#### REQUEST FOR FINAL PLAT SUBDIVISION APPROVAL

THE UNDER PLAT APPRO	SIGNED HEREBY REQUESTS AN INSP DVAL.	ECTION OF SUBDIVISION FOR FINAL
APPLICANT	Skyline Construction Services	
ADDRESS:	996-B Milledgeville Rd.	
	Eatonton, GA 31024	
PHONE:	706-485-4707	
PROPERTY (	OWNER IS DIFFERENT FROM ABOVE: ADDRESS:	
	PHONE:	
PROPERTY	•	
SUBDIVISIO	N NAME: Plantation Pines Ph 3	
LOCATION:	Greenway Drive, Eatonton, GA 31024	
MAP 086	N NAME: Plantation Pines Ph 3 Greenway Drive, Eatonton, GA 31024 PARCEL 005 NUMBER OF ACRES	31.90 PHASE 3
SUPPORTIN	IG INFORMATION ATTACHED TO A	PPLICATION:
	R COPIES OF THE AS-BUILT SURVEY	
	D FOR PERFORMANCE/MAINTENANCE	
DEDI	CATION DEEDS FOR EASEMENTS, STR	REEIS, and RIGHT-OF-WAYS
*APPLICANT HEREBY AFFIRMS THAT APPLICANT IS THE PROPERTY OWNER OR HAS THE LEGAL AUTHORITY TO SIGN THIS FORM ON OWNER'S BEHALF AND APPLICANT AGREES TO INDEMNIFY AND HOLD PUTNAM COUNTY HARMLESS IN THE EVENT IT IS DETERMINED APPLICANT DOES NOT HAVE SUCH LEGAL AUTHORITY.		
*SIGNATUR	E OF APPLICANT: James H. Tenklins Tr.	<b>DATE:</b> Jan 20, 2023
	FOR OFFICE U	SE
AMOUNT:	\$ \$330.00 CHECK,**O.	
CASH	\$_\$330.00 CHECK NOCREDIT CARD RECE	IPT#
DATE FILED	D:BOC MEETING	DATE SIGNED:



#### File Attachments for Item:

10. Approval of 2023 Contract with Eatonton-Putnam Chamber of Commerce (staff-CC)

#### STATE OF GEORGIA COUNTY OF PUTNAM

# 2023 CONTRACT PUTNAM COUNTY BOARD OF COMMISSIONERS AND EATONTON-PUTNAM CHAMBER OF COMMERCE DBA/VISIT EATONTON

**WHEREAS**, the Board of Commissioners of Putnam County, Georgia (the "Board") recognizes the importance of tourism; and

**WHEREAS**, the Board desires to promote tourism and economic development within Putnam County; and

**WHEREAS**, the Eatonton-Putnam Chamber of Commerce DBA/Visit Eatonton (the "Chamber") works in concert with the Putnam Development Authority, the Downtown Development Authority, Main Street, the Eatonton-Putnam Arts Foundation, the Tourism, Arts & Heritage Board, Rock Eagle 4-H Conference Center, Historic Piedmont Scenic-Byways and many other regional and state organizations.

**NOW, THEREFORE**, for and in consideration of the mutual benefits to the parties, the undersigned parties agree as follows:

#### 1. **Obligations of Chamber.** The Chamber shall

- a. Coordinate tourist related activities with the Tourism, Arts, & Heritage Group and the Putnam Development Authority in promoting tourism and its growth for our community;
- b. Work in partnership with all state, regional, and local groups to promote Putnam County as a world class destination for leisure travel, using available trade show events and other similar activities;
- c. Promoting Putnam County as a "working getaway" to corporate entities;
- d. Provide economic development information for specific prospects, pertaining to tourism or business development related to tourism;
- e. Work with state agencies to promote tourism and recreation areas of Putnam County, including creating and promoting events that bring tourists to area;
- f. Attend and supply consumer shows with tourist information;

- g. Design, publish and provide brochures for tourist information relating to Putnam County and supply to all State Welcome Centers. Brochures cover lodging, restaurants, camping, historic sites, and shopping;
- h. Work with the Leadership Putnam Program (and its participants) to development a better understanding of what Putnam County has to offer;
- i. Provide staff dedicated to promoting tourism, events and tourism products;
- j. Provide reports of tourism activities, statistical data, as requested, to the Board of Commissioners. Said reports to contain the results of the Chamber's efforts on the County's behalf as outlined herein above. Reports shall contain what future plans are being worked on, as well as the economic impact, as best as possible to Putnam County of the Chamber's efforts. Reports will include visitation numbers, inquiries and leads from website, state, and southeastern advertising, as well as values of media advertising and articles.
- k. Complete annual audit or compliance review;
- 1. Conduct "visitor survey" for research purposes, to determine where visitors are from, number in their party, why they are here, whether they are overnighting, and their expected expenditures; and
- m. Comply with all local, state & federal laws.

#### 2. **Obligations of Board.** The Board shall

- a. The Board shall pay to the Chamber, as a designated destination marketing organization and an official designated tourism non–profit organization (501c-6), sixty percent (60%) of the hotel-motel tax collected, to be used for completion of the Chamber's obligations herein and to promote tourism within Putnam County.
- 3. **Term.** The initial term for this Agreement shall be for one year, commencing upon execution of this agreement by both parties.
- 4. **Entire Agreement.** This Agreement contains the entire agreement for the parties and there are no other promises or conditions in any other agreement whether oral or written. This Agreement supersedes any prior written or oral agreements between the parties.
- 5. **Amendment.** This Agreement may be modified or amended if the amendment is made in writing and is signed by both parties.

- 6. **Severability.** If any provision of this Agreement shall be held to be invalid or unenforceable for any reason, the remaining provisions shall continue to be valid and enforceable. If a court finds that any provision of this Agreement is invalid or unenforceable, and that by limiting such provision it would become valid and enforceable, then such provision shall be deemed to be written, construed, and enforced as so limited.
- 7. **Waiver of Contractual Right.** The failure of either party to enforce any provision of this Agreement shall not be construed as a waiver of limitation of that party's right to subsequently enforce and compel strict compliance with every provision of this Agreement.
- 8. **Applicable Law.** This Agreement shall be governed by the laws of the State of Georgia.
- 9. **Assignment.** Chamber agrees that it will not assign, sell, transfer, delegate or otherwise dispose of any rights or obligations under this Agreement without the prior written consent of the Board. Any purported assignment, transfer, or delegation shall be null and void. Subject to the foregoing, this Agreement shall be binding upon and shall inure to the benefit of the parties and their respective heirs, legal representatives, successors, and permitted assigns, and shall not benefit any person or entity other than those enumerated above.
- 10. **Counterparts.** This Agreement may be executed in several counterparts, each of which shall be an original and all of which shall constitute but one and the same instrument.

Failure to adhere to all conditions of this contract will result in the forfeiture of funds.

**WITNESS**, the hands and seals of the parties, this 3<sup>rd</sup> day of February 2023.

PUTNAM COUNTY	OF COMMERCE DBA/VISIT EATONTON			
By:	By:			
As its:	As its:			
Date:	Date:			

#### File Attachments for Item:

11. Request by AT&T for a Right-of-Way Permit for Greensboro Road and Loch Way (staff-PW)



Payment Received: \$55.00

Official Use Only
Permit No.

# PUTNAM COUNTY RIGHT-OF-WAY PERMIT APPLICATION

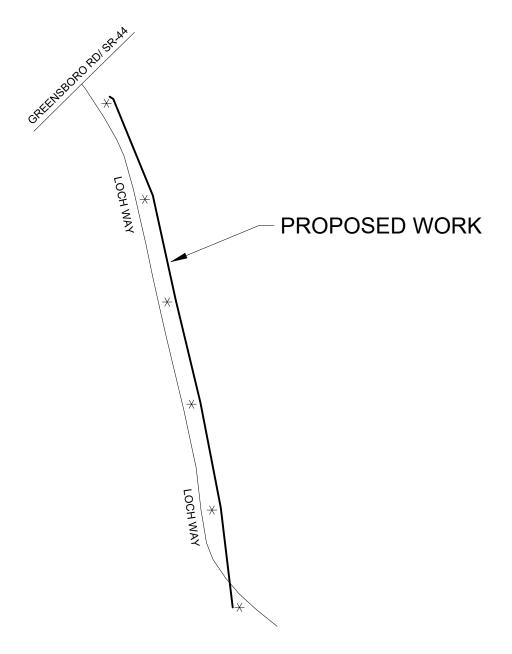
Date: 01/10/2023 CONTRACTOR NAME: AT&T			TELEPHONE NO.	770-784-2306
WORK TO BE DONE ON R.O.W. OF	GRE	ENSBORO RD	AND	LOCH WAY
DESCRIPTION OF WORK: A02HAD4 - C			4CT AERIAL FIBER CA	
DESCRIPTION OF WORK.				
DATE WORK TO BEGIN: 04/28/202	3			
COMPLETION DATE: 05/26/2023				
ANY CRANE/BOOM LIFTING DEVICE (	OR SCAFFOR	RLDING TO BE USE	D ON SITE Y	ES NO
<b>IF YES</b> – PLEASE PROVIDE A SKETCH (	OF LOCATIO	N OF EQUIPMENT	& SAFETY MEASURE	S <u>MUST</u> BE SUBMITTED
WITH THIS APPLICATION.				
WORK AREA UNDER THIS PERMIT IS	APPROXIMA	ATELY	1 <u>480'</u> LENGTH	WIDTH
DOES YOUR BOND COVER PATCH WO	ORK	YES	<b>✓</b> NO	
WILL THIS PERMIT REQUIRE BORING		YES	NO	
WILL YOU NEED TO CLOSE A ROAD		YES	NO	
WILL YOU NEED TO CUT A SIDEWALK	(	YES	NO	
Note: Permittee shall comply in who	le with this	permit, which is i	ssued in accordance	with PUTNAM COUNTY
CODES & ORDINANCES.				
The closing of any road requires a sk	etch to be s	ubmitted and alte	rnate route to be ap	proved by the Putnam
County Public Works Department.				
Applicant: EDWARD MINGE		Contact, If not Ap	plicant	
		Telephone:		
Company Name: AT&T			F	ax:
Mobile Phone: <u>770-784-2306</u>	Address:			
City:	State:		Zip Code:	
<b>~</b>				
Know what's below.  Call before you dig.				
OFFICE LISE ONLY:				

Date \_\_\_\_\_ Receipt # \_\_\_\_

# **VICINITY MAP**


**NOT TO SCALE** 

# PUTNAM COUNTY, GA



# SYMBOL LEGEND

Proposed	Existing	Description
~		AERIAL CABLE
т	——т—	BURIED CABLE
<b>—</b>	<u> </u>	PIPE/CONDUIT
	N/A	DBORE
<del>*</del>	*	POWER POLE
0	0	AT&T POLE
<b>──</b> ≺		GUY & ANCHOR
		HANDHOLE MANHOLE
	N/A	CUT PAVEMENT



CONSTRUCTION TO VERIFY PLANT PRIOR TO STARTING WORK.

#### GENERAL NOTES:

- ALL MEASUREMENTS SHOWN IN FEET.
- WORK TO BE PERFORMED BY CONTRACT FORCES.
- TRAFFIC CONTROL ACCORDING TO MUTCD.
- MIN 18'-0" CLEARANCE TO BE MAINTAINED OVER ALL ROADS AND HIGHWAYS.

ALL EXISTING VISIBLE UTILITIES HAVE BEEN SHOWN.
CONSTRUCTION TO VERIFY BURIED PLANT PRIOR TO STARTING
WORK

#### SCOPE OF WORK:

#### AT&T CONSTRUCTION FORCES TO:

- LASH 1480' OF NEW 144CT AERIAL FIBER CABLE TO EXISTING STRANDS.
- REPLACE GUY/ANCHORS.
- PURPOSE OF INSTALL IS TO PROVIDE FIBER FOR FUTURE WIRELESS SERVICE.



Know what's DClOW. Call before you dig.



PROPOSED TELEPHONE FACILITIES
ON RIGHT OF WAY OF
PUTNAM COUNTY

LOCH WAY

NPANNX:

706485

Designer:

EDWARD MINGE Phone:

770-784-2306

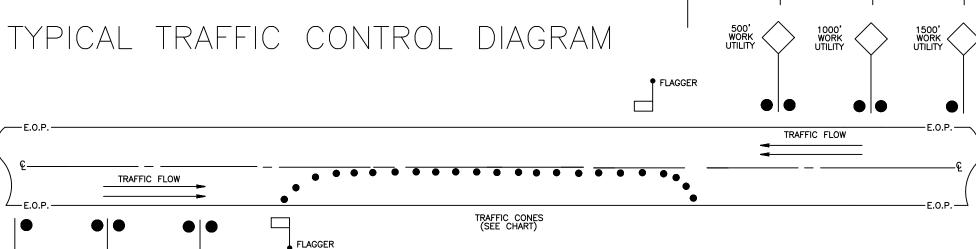
Project #:

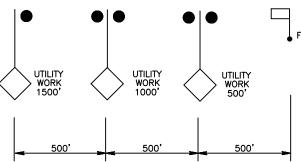
A02HAD4

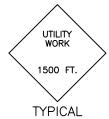
#: PRINT 1 OF 4











500'

500'

SIGNS TO BE 48" x 48" W / BLACK LETTERS ON ORANGE BACKGROUND

#### SPACING FOR CONES

POSTED TRAFFIC SPEED (M.P.H.)	CONE SPACING (FEET)
15 OR UNDER	10'
20	20'
25	25'
30	30'
35	35'
40	40'
45 OR ABOVE	SAME AS POSTED SPEED

#### NOTE:

SIGNS TO BE PLACED ON PORTABLE STANDS WITH SAND BAGS TO PREVENT BLOWING OVER & WITH TYPE "B" FLASHER SIGNS TO BE PLACED ON SHOULDER

A CERTIFIED FLAGMAN OR POLICEMAN WILL BE EMPLOYED TO DIRECT TRAFFIC FLOW AT EACH WORK LOCATION.

SAFETY FIRST !



PROPOSED TELEPHONE FACILITIES ON RIGHT OF WAY OF **PUTNAM COUNTY** 

LOCH WAY

NPANNX:

706485

Designer:

**EDWARD MINGE** 

Phone:

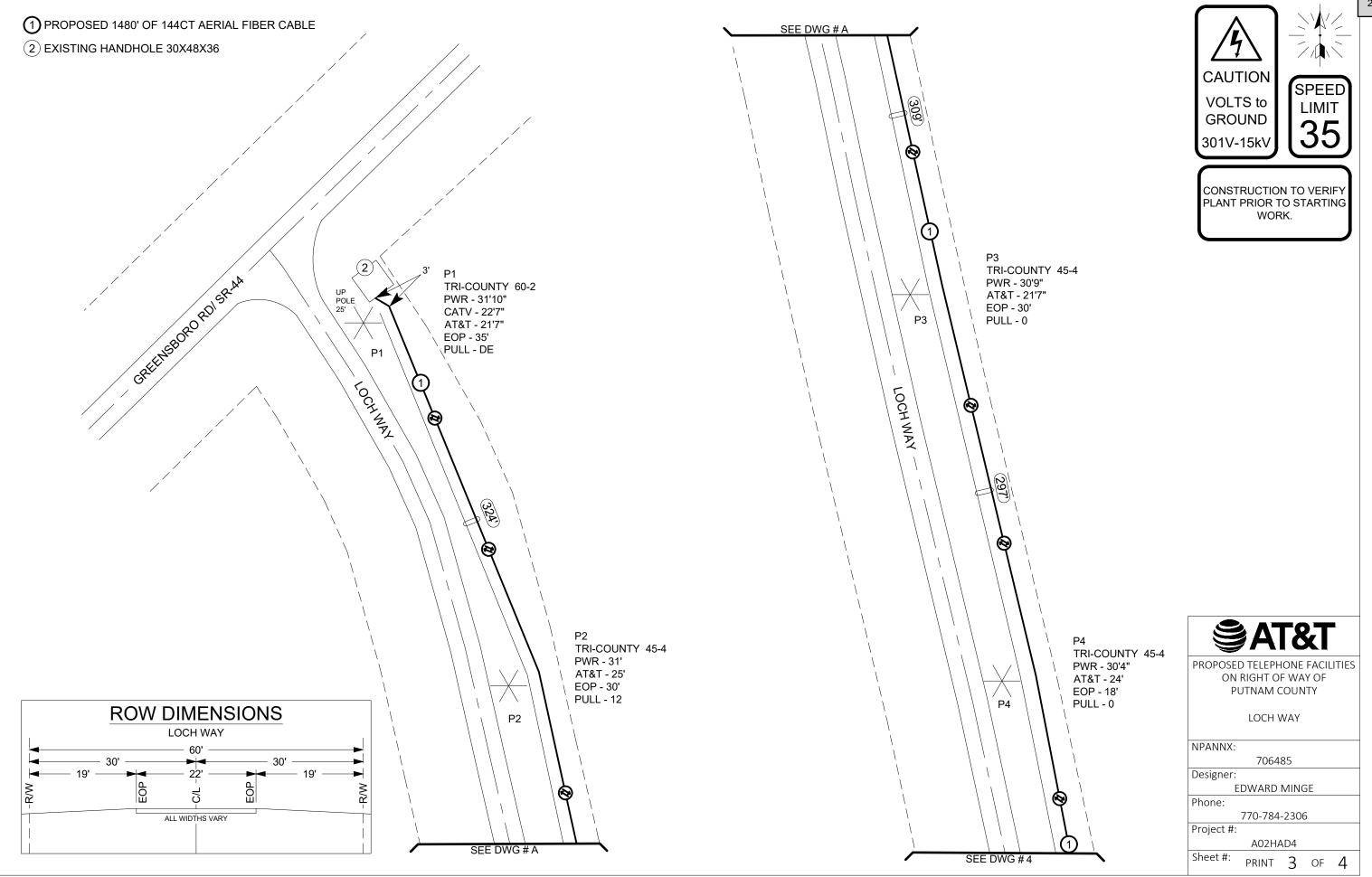
770-784-2306

Project #:

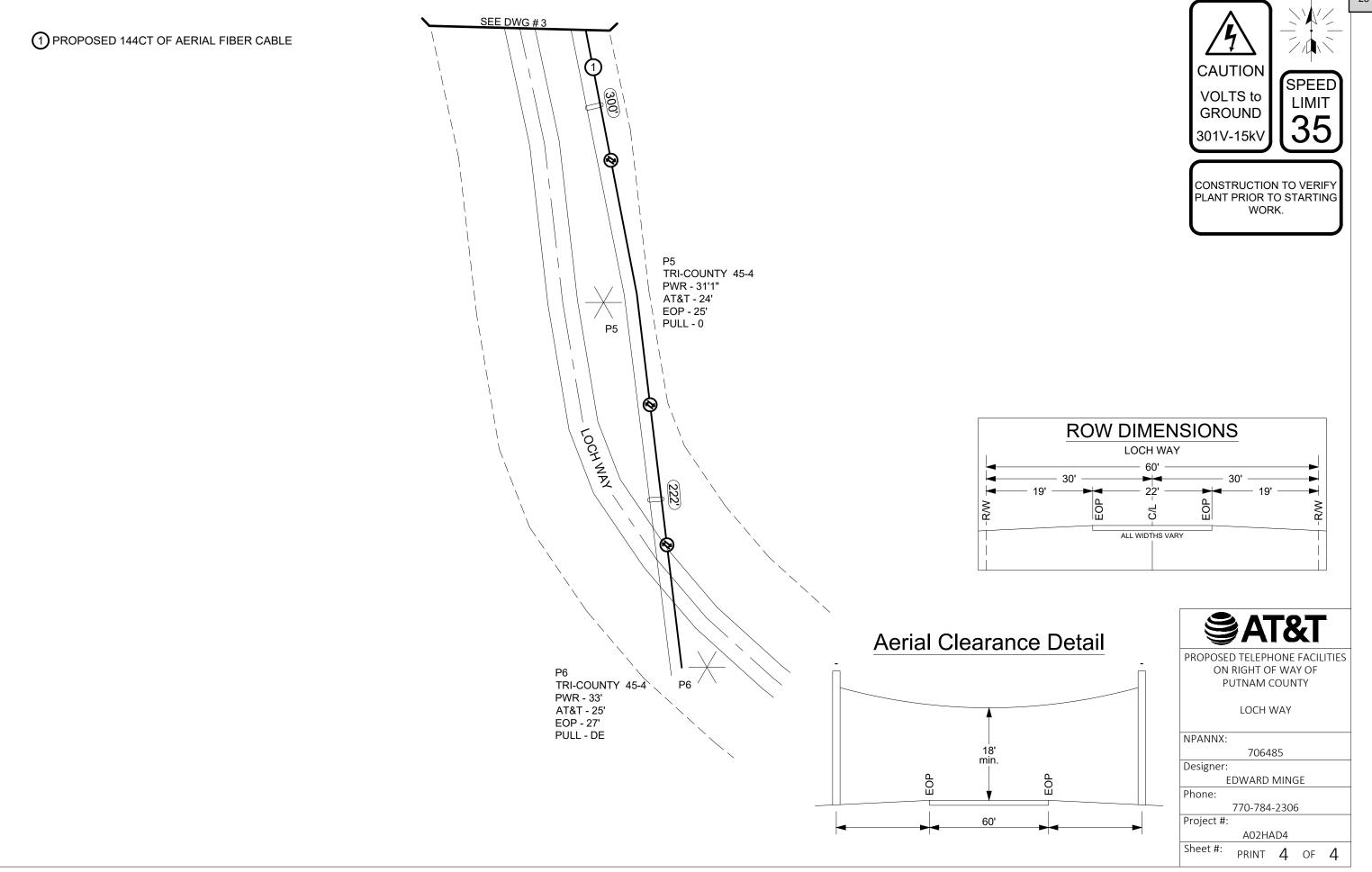
A02HAD4

PRINT 2 OF 4









## **Right-of-Way Permit**

#### **Putnam County Public Works Department**

115 S. Forrest Street

Eatonton, Georgia 31024

706-485-8817

Permit Number: 20230015



Job Location: Greensboro Rd & Loch Way

City, State, Zip: Eatonton, Ga 31024

Permit Type: Right of Way Permit #: 20230015

APN: Date Issued:

Right of Way: 60

Job Description: A02HAD4 - OVERLASH APPROX. 1480' OF 144CT AERIAL FIBER CABLE TO EXISTING

STRANDS.

Applicant Name: AT&T/ Patrick MengeOwner: Putnam Co BOCAddress: 7264 Industrial Blvd NEAddress: 117 Putnam DrCity,State,Zip: Covington, Ga 30014City,State,Zip: Eatonton, Ga 31024

Phone: 770-784-2306 Phone: 706-485-5826

Email: putnamboc@putnamcountyga.us

Fee Amount Payment Date Amount

Total Fee: \$0.00

Total Paid: \$0.00

Putnam County hereby grants this permit to use the county right-of-way along the above-named road for the above stated purpose.

Permittee agrees to abide by all of the rules and regulations of Putnam County during construction and at all times thereafter.

Permittee shall be responsible for placing the right-of-way in like condition as they found it.

Putnam County may cancel this permit at any time for any reason or no reason and shall not be liable for any damages or costs which shall incur.

This permit does not grant any right, title, or interest in the county right-of-way.

County Official	Date

#### File Attachments for Item:

12. Request by Tyrone Turner for a Right-of-Way Permit for 143 Napier Road (staff-PW)



# **Miscellaneous Application**

Date: 01/13/2023

Applicant / Contra	actor		
City, State, Zip: Phone: Emai:	Tyrone Turner 511 Te fair St Dub in, Ga 31021 478-278-6402 143 Napier Rd	Contractor: Address: City, State, Zip: Phone: Emai:	ETurner Construction 511 Te fair St Dub in, Ga 31021 478-278-6402 478-278-6402
Project Description	n: Boring 2" septic pipe x 50' ong , for drain	nage ine	
Right-of-Way			
Start Date: Comp ete Date: Crane/Lifting: Length: Width:	02/06/2023 02/10/2023 No 50' 2"	Patch Work: Require Boring: Road C osure: Cut Sidewa k:	Yes Yes No No
Road Name Char	nge		
Proposed Name: Road Length: Paved/Unpaved: Private/County: Intersecting Roads Reason:	Paved County/City Road :	# of Homeowners: Notified: # of Businesses: Notified: Subdivision:	No No
Road Acceptance	•		
Property Owner: Address: City, State, Zip: Phone Emai:		Compaction Report Soi Testing Report: Security Bond: As bui t p at: Showing Curb Cuts Road Dedication:	
Road Abandonm	ent		
Road Length: Paved/Unpaved: Reason:	Paved	# of Homeowners: Notified: # of Businesses: Notified:	No No
Adopt-A-Roadwa	у		
Request Type: Permit #: Name for Sign: Road Name:	New	Starting Point: Ending Point: # of Workers: Pickup Dates:	

I do hereby certify that the information contained herein is true and corre			
De a Smith	01/13/2023		

Date

Name

29

## **Right-of-Way Permit**

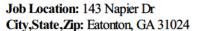
#### **Putnam County Public Works Department**

115 S. Forrest Street

Eatonton, Georgia 31024

706-485-8817

Permit Number: 20230016



APN: 056A027 Right of Way: 0

**Job Description:** Boring 2" septic pipe x 50' long, for drainage line

Applicant Name: Tyrone Turner Address: 511 Telfair St

City, State, Zip: Dublin, Ga 31021

**Phone:** 478-278-6402

Email:

Permit Type: Right of Way Permit Permit #: 20230016

**Date Issued:** 

Owner: Della Smith Address: 511 Telfair St

City, State, Zip: Dublin, GA 31021

Phone: 478-278-6402

Email:

Fee	Amount	Payment Date	Amount
Right-Of-Way Permit	\$55.00	01/13/2023	\$55.00
	Total Fee: \$55.00		Total Paid: \$55.00

Putnam County hereby grants this permit to use the county right-of-way along the above-named road for the above stated purpose.

Permittee agrees to abide by all of the rules and regulations of Putnam County during construction and at all times thereafter.

Permittee shall be responsible for placing the right-of-way in like condition as they found it.

Putnam County may cancel this permit at any time for any reason or no reason and shall not be liable for any damages or costs which shall incur.

This permit does not grant any right, title, or interest in the county right-of-way.

County Official	Date



#### File Attachments for Item:

13. Request by Charter Spectrum for a Right-of-Way Permit for Parks Mill Road (staff-PW)



Payment Received: \$55.00

Official Use Only
Permit No. \_\_\_\_\_

# PUTNAM COUNTY RIGHT-OF-WAY PERMIT APPLICATION

Date: 1/24/2023			
CONTRACTOR NAME: Charter Sp	ectrum/ Ficoa Communications	TELEPHONE NO.	530-768-4712
WORK TO BE DONE ON R.O.W. OF	Parks Mill Rd	AND	Wood Rd
DESCRIPTION OF WORK:			
CHARTER COMMUNICATIONS PROF	POSES TO AERIAL NEW STI	RAND 7,232 FT, RISE	ER UP AND DOWN 40 FT,
TRENCH 14 FT AND DIRECTIONAL E	BORE 694 FT TO INSTALL 2"	FIBER OPTIC CABL	E TO PROVIDE SERVICE
TO PARKS MILL RD, PUTNAM CO	UNTY, BUCKHEAD, GA 30	0625 INSIDE AND (	OUTSIDE THE ROW OF
PUTNAM COUNTY, GA.			
DATE WORK TO BEGIN: 2/12/2023			
COMPLETION DATE: 8/12/2023			
ANY CRANE/BOOM LIFTING DEVICE O	R SCAFFORLDING TO BE USEI	O ON SITEYE	S NO
<b>IF YES</b> – PLEASE PROVIDE A SKETCH O	F LOCATION OF EQUIPMENT	& SAFETY MEASURES	MUST BE SUBMITTED
WITH THIS APPLICATION.			
WORK AREA UNDER THIS PERMIT IS A	PPROXIMATELY	7940' LENGTH	12" WIDTH
DOES YOUR BOND COVER PATCH WO	RK YES	NO	
WILL THIS PERMIT REQUIRE BORING	<b>✓</b> YES	NO	
WILL YOU NEED TO CLOSE A ROAD	YES	<b>V</b> NO	
WILL YOU NEED TO CUT A SIDEWALK	YES	NO	
Note: Permittee shall comply in whol	e with this permit, which is is	sued in accordance v	with PUTNAM COUNTY
CODES & ORDINANCES.			
The closing of any road requires a ske	tch to be submitted and alter	rnate route to be app	proved by the Putnam
County Public Works Department.			
Applicant: Jeffrey Harris	Contact, If not App	olicant	
	Telephone:		
Company Name: Charter Specti	·	Fa	ax:
Mobile Phone: 530-768-4712	Address: 495 Hawthorn		
City: Athens	State: Georgia	Zip Code: 30606	
Know what's below. Call before you dig.			
OFFICE USE ONLY:			

Date \_\_\_\_\_ Receipt # \_\_\_\_






# 3690777 - 533175 - PARKS MILL RD, PUTNAM COUNTY, BUCKHEAD, GA 30625

CHARTER COMMUNICATIONS PROPOSES TO AERIAL NEW STRAND 7,232 FT, RISER UP AND DOWN 40 FT, TRENCH 14 FT AND DIRECTIONAL BORE 694 FT TO INSTALL 2" FIBER OPTIC CABLE TO PROVIDE SERVICE TO PARKS MILL RD, PUTNAM COUNTY, BUCKHEAD, GA 30625 INSIDE AND OUTSIDE THE ROW OF PUTNAM COUNTY, GA.

# NOT TO SCALE



**WORK AREA**-





DATE **REVISION** 

**VICINITY MAP** 

# - EX. PEDESTAL - PROPOSED PEDESTAL - EX. CATV VAULT - PROPOSED CATV VAULT ------ CATV TRENCH ROUTE - STORM DRAINAGE - SANITARY SEWER −SS - STORM SEWER ——A—— - CATV AERIAL ROUTE - PRIVATE FENCE - STORM DRAIN INLET - CATCH BASIN - SANITARY MANHOLE - STORM MANHOLE - JOINT USE POLE

**LEGEND** 

- PROPOSED BORE PIT

- EX. JOINT USE POLE

- EDGE OF PAVEMENT

- BACK OF CURB

- DRIVEWAY

- RIGHT OF WAY

- AERIAL RISER

- JOINT USE POLE WITH TRANSFORMER

- EX. HAND HOLE

--- - ANCHOR

— **W** — − WATER

- PROPOSED HAND HOLE

<u>BUILD</u> DESCRIPTION QUANTITY UNIT FT **DIRECTIONAL BORE** 694 FT TRENCH 14 OVERPULL EXISTING CONDUIT FT 0 BORE PITS EΑ **NEW HANDHOLE EXISTING VAULTS NEW PEDESTALS** 3 NOTE: CITY SIGNATURES VALID FOR 1 YEAR AFTER DATE OF SIGNATURE FT **NEW STRAND** 7,232 **AERIAL RISER** 40 FT OVERLASH FT 0 MANHOLES EA **NEW ANCHORS** 0 EΑ **EXISTING ANCHORS** 26 **NEW POLES** 27 **EXISTING POLES** TOTAL PROJECT FOOTAGE 7,980 SHEET INDEX

**PUTNAM COUNTY** 

**ENGINEERING DEPARTMENT** 

FOR PUTNAM COUNTY ENGINEERING USE ONLY


**COVER PAGE** 

PLAN OVERVIEW

3-10. PLAN VIEWS 1-8

TRAFFIC CONTROL PLAN

SHEET NO: 1 OF 11 DATE: 06/27/2022







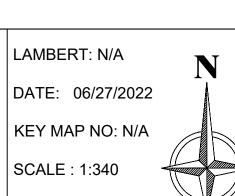
PLAN OVERVIEW

3690777 - 533175 - PARKS MILL RD, PUTNAM COUNTY, BUCKHEAD, GA 30625 - PUTNAM COUNTY




DESIGNED BY: ASPEN UTILITY COMPANY

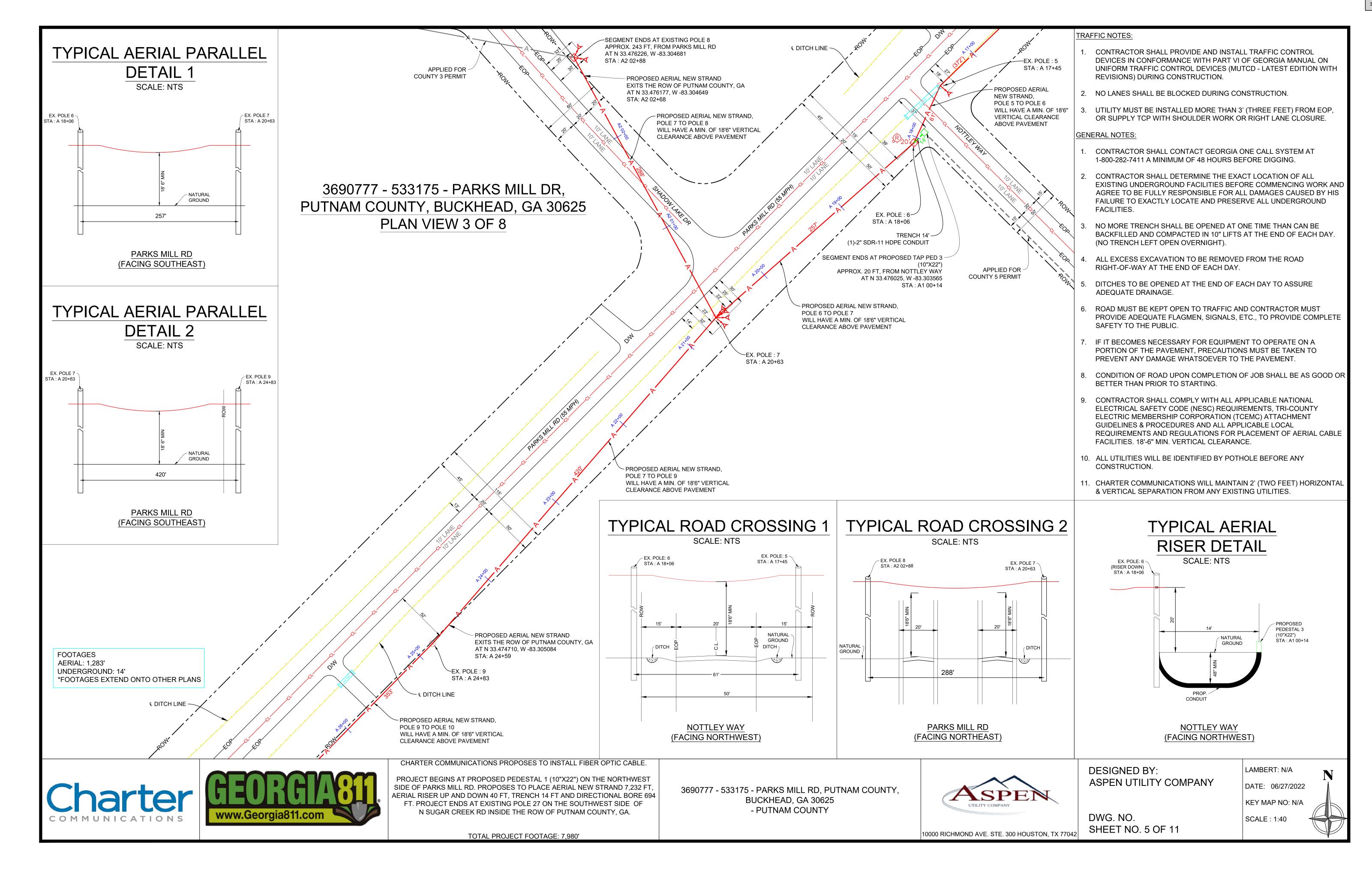
DWG. NO. SHEET NO. 2 OF 11





TRAFFIC NOTES:

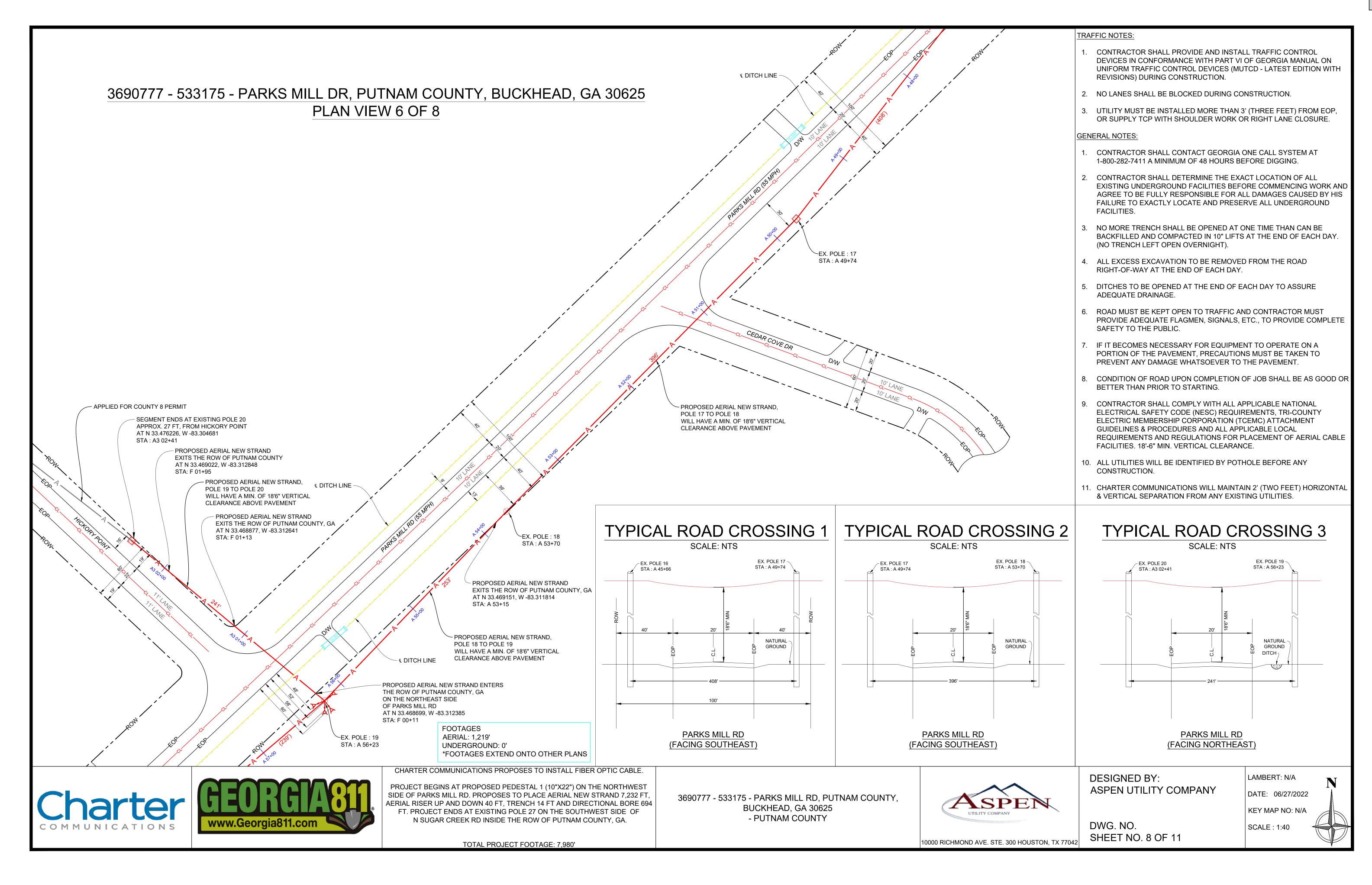
#### **ROAD BORE DETAIL 1** ROAD BORE DETAIL 2 CONTRACTOR SHALL PROVIDE AND INSTALL TRAFFIC CONTROL DEVICES IN CONFORMANCE WITH PART VI OF GEORGIA MANUAL ON € DITCH LINE SCALE: NTS SCALE: NTS UNIFORM TRAFFIC CONTROL DEVICES (MUTCD - LATEST EDITION WITH REVISIONS) DURING CONSTRUCTION. APPLIED FOR MORGAN COUNTY PERMIT ~ € DITCH LINE 2. NO LANES SHALL BE BLOCKED DURING CONSTRUCTION. 3. UTILITY MUST BE INSTALLED MORE THAN 3' (THREE FEET) FROM EOP, OR SUPPLY TCP WITH SHOULDER WORK OR RIGHT LANE CLOSURE. **GENERAL NOTES** PROJECT BEGINS AT PROPOSED TAP PED 1 1. CONTRACTOR SHALL CONTACT GEORGIA ONE CALL SYSTEM AT PROPOSED -APPROX. 158 FT, FROM WOOD RD 1-800-282-7411 A MINIMUM OF 48 HOURS BEFORE DIGGING. PEDESTAL 2 PEDESTAL 1 PEDESTAL 2 AT N 33.479822, W -83.300057 (10"X22") STA: A 01+65 (10"X22") (10"X22") - NATURAL - NATURAL STA : A 00+00 STA : A 01+65 STA: A 00+00 GROUND GROUND STA: A 04+18 2. CONTRACTOR SHALL DETERMINE THE EXACT LOCATION OF ALL EXISTING UNDERGROUND FACILITIES BEFORE COMMENCING WORK AND AGREE TO BE FULLY RESPONSIBLE FOR ALL DAMAGES CAUSED BY HIS FAILURE TO EXACTLY LOCATE AND PRESERVE ALL UNDERGROUND PROP. CONDUIT PROP. CONDUIT DIRECTIONAL BORE 165'-(1)-2" SDR-11 HDPE CONDUIT NO MORE TRENCH SHALL BE OPENED AT ONE TIME THAN CAN BE BACKFILLED AND COMPACTED IN 10" LIFTS AT THE END OF EACH DAY. (NO TRENCH LEFT OPEN OVERNIGHT). PARKS MILL RD PARKS MILL RD 4. ALL EXCESS EXCAVATION TO BE REMOVED FROM THE ROAD (FACING NORTHWEST) (FACING NORTHWEST) RIGHT-OF-WAY AT THE END OF EACH DAY. € DITCH LINE 5. DITCHES TO BE OPENED AT THE END OF EACH DAY TO ASSURE ADEQUATE DRAINAGE. PROPOSED TAP PED 2 (10"X22") 6. ROAD MUST BE KEPT OPEN TO TRAFFIC AND CONTRACTOR MUST ROAD BORE DETAIL 3 AT N 33.479419, W -83.300301 TYPICAL AERIAL STA: A 01+65 WOOD RD PROVIDE ADEQUATE FLAGMEN, SIGNALS, ETC., TO PROVIDE COMPLETE SAFETY TO THE PUBLIC. SCALE: NTS RISER DETAIL IF IT BECOMES NECESSARY FOR EQUIPMENT TO OPERATE ON A SCALE: NTS EX. POLE 1 PORTION OF THE PAVEMENT, PRECAUTIONS MUST BE TAKEN TO (RISER UP) PREVENT ANY DAMAGE WHATSOEVER TO THE PAVEMENT STA: A 06+94 8. CONDITION OF ROAD UPON COMPLETION OF JOB SHALL BE AS GOOD OF BETTER THAN PRIOR TO STARTING. **DIRECTIONAL BORE 253'** (1)-2" SDR-11 HDPE CONDUIT 9. CONTRACTOR SHALL COMPLY WITH ALL APPLICABLE NATIONAL ELECTRICAL SAFETY CODE (NESC) REQUIREMENTS, TRI-COUNTY ELECTRIC MEMBERSHIP CORPORATION (TCEMC) ATTACHMENT PROPOSED -- PROPOSED HANDHOLE 1 **BOREPIT 1** GUIDELINES & PROCEDURES AND ALL APPLICABLE LOCAL HANDHOLE 1 STA: A 06+62 STA: A 06+62 - NATURAL GROUND (4'X4'X4') REQUIREMENTS AND REGULATIONS FOR PLACEMENT OF AERIAL CABLE GROUND STA: A 04+18 FACILITIES. 18'-6" MIN. VERTICAL CLEARANCE. 10. ALL UTILITIES WILL BE IDENTIFIED BY POTHOLE BEFORE ANY PROP. CONDUIT 3690777 - 533175 - PARKS MILL DR, CONSTRUCTION. PUTNAM COUNTY, BUCKHEAD, GA 30625 11. CHARTER COMMUNICATIONS WILL MAINTAIN 2' (TWO FEET) HORIZONTAL & VERTICAL SEPARATION FROM ANY EXISTING UTILITIES. PLAN VIEW 1 OF 8 PARKS MILL RD PARKS MILL RD (FACING NORTHWEST) (FACING NORTHWEST) **BORE DETAIL** SCALE: NTS PROPOSED BOREPIT (4'X4'X4') AT N 33.478839, W -83.300760 STA: A 04+18 **DIRECTIONAL BORE 244'** (1)-2" SDR-11 HDPE CONDUIT APPLIED FOR COUNTY 2 PERMIT -PROPOSED HANDHOLE 1 AT N 33.478334, W -83.301287 STA: A 06+62 DIRECTIONAL BORE 32' -(1)-2" SDR-11 HDPE CONDUIT STA: A 06+94 **FOOTAGES** AERIAL: 45' PARKS MILL RD **UNDERGROUND: 694'** (FACING NORTHEAST) \*FOOTAGES EXTEND ONTO OTHER PLANS CHARTER COMMUNICATIONS PROPOSES TO INSTALL FIBER OPTIC CABLE. **DESIGNED BY:** LAMBERT: N/A PROJECT BEGINS AT PROPOSED PEDESTAL 1 (10"X22") ON THE NORTHWEST ASPEN UTILITY COMPANY DATE: 06/27/2022 SIDE OF PARKS MILL RD. PROPOSES TO PLACE AERIAL NEW STRAND 7,232 FT, 3690777 - 533175 - PARKS MILL RD, PUTNAM COUNTY, AERIAL RISER UP AND DOWN 40 FT, TRENCH 14 FT AND DIRECTIONAL BORE 694 BUCKHEAD, GA 30625 KEY MAP NO: N/A FT. PROJECT ENDS AT EXISTING POLE 27 ON THE SOUTHWEST SIDE OF - PUTNAM COUNTY N SUGAR CREEK RD INSIDE THE ROW OF PUTNAM COUNTY, GA. DWG. NO. SCALE: 1:40 SHEET NO. 3 OF 11 10000 RICHMOND AVE. STE. 300 HOUSTON, TX 77042 TOTAL PROJECT FOOTAGE: 7,980'














# ROAD WORK CW20-1D 36" X 36" G20-2 36" X 18" (Flgs-See Note 1) 55 CW13-1P 24" X 24" (See Note 2) **▲** MPH ⊢ CW20-1D 36" X 36" (Flags-See Note 1) ROAD WORK CW13-1P 24" X 24" (See Note 2) G20-2 36" X 18" MPH Channelizing devices may be omitted if the work area is a minimum of 30' from the nearest traveled way. Shadow Vehicle with TMA and high Shadow Vehicle with TMA and high intensity rotating, flashing, oscillating or strobe lights. (See notes 4 & 5) intensity rotating, flashing, oscillating or strobe lights. (See notes 4 & 5) Chevron Alignment (CW 1-8L) signs — SHALL be placed on every other channelizing device along taper END ROAD WORK UNEVEN G20-2 36" X 18" LANES CW8-11 36" X 36" (See Note 2) END ROAD WORK SHOULDER WORK AHEAD G20-2 36" X 18" CW21-5 36" X 36" ROAD WORK AHEAD CW20-1D 36" X 36" (Flags-See Note 1) CW13-1P 24" X 24" (See Note 2)

TRAFFIC CONTROL PLAN SECTION SHALL BE

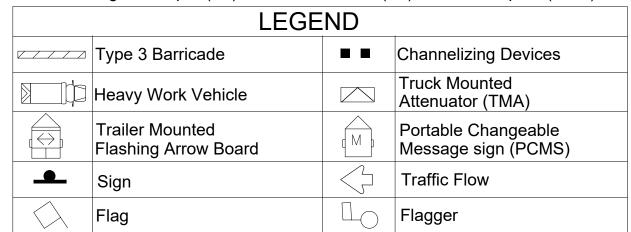
COMPLETED BY ENGINEER							
ROADWAY	POSTED SPEED	TAPER LENGTH	SPACING CHANNELIZING DEVICES		SIGN SPACING	BUFFER SPACE	
	OI EED	LENGTH	TAPER	TANGENT		OI NOL	
N SUGAR CREEK RD	25	180'	30'	60'	120'	120'	
RIDGEVIEW RD	30	180'	30'	60'	120'	120'	
WOOD RD	30	180'	30'	60'	120'	120'	
NOTTLEY WAY	30	180'	30'	60'	120'	120'	
PARKS MILL DR	30	180'	30'	60'	120'	120'	
SHADOW LAKE DR	30	180'	30'	60'	120'	120'	
PARKS MILL RD	55	660'	55'	110'	500'	295'	
CEDAR COVE DR	30	180'	30'	60'	120'	120'	

Posted Speed	Formula	Minimum Desirable Taper Lengths"L"  **  10' 11' 12'		Suggested Maximum Spacing of Channelizing Devices On a On a		Maximum Sign Spacing "X"	Suggested Longitudinal Buffer Space	
		Offset	Offset	Offset	On a Taper	Tangent	Distance	"B"
30		150'	165'	180'	30'	60'	120'	120'
35	L=WS <sup>2</sup> /60	205'	225'	245'	35'	70'	160'	120'
40		265'	295'	320'	40'	80'	240'	155'
45		450'	495'	540'	45'	90'	320'	195'
50		500'	550'	600'	50'	100'	400'	240'
55		550'	605'	660'	55'	110'	500'	295'
60	L=WS	600'	660'	720'	60'	120'	600'	350'
65		650'	715'	780'	65'	130'	700'	410'
70		700'	770'	840'	70'	140'	800'	475'
75		750'	825'	900'	75'	150'	900'	540'

\* Conventional Roads Only

\*\* Taper lengths have been rounded off.

L=Length of Taper (FT) W=Width of Offset(FT) S=Posted Speed(MPH)



WORK SPACE ON SHOULDER

WORK SPACE NEAR SHOULDER





PUTNAM COUNTY ENGINEERING DEPARTMENT 3690777 - 533175 - PARKS MILL RD, PUTNAM COUNTY, BUCKHEAD, GA 30625 - PUTNAM COUNTY



10000 RICHMOND AVE. STE. 300 HOUSTON, TX 77042

DESIGNED BY: ASPEN UTILITY COMPANY

DWG. NO. SHEET NO. 11 OF 11 LAMBERT: N/A

DATE: 06/27/2022

KEY MAP NO: N/A

SCALE: NTS

KEY MAP NO

### **Right-of-Way Permit**

#### **Putnam County Public Works Department**

115 S. Forrest Street

Eatonton, Georgia 31024

706-485-8817

Permit Number: 20230026

Job Location: Parks Mill Rd Permit Type: Right of Way Permit

City, State, Zip: Eatonton, Ga 31024 Permit #: 20230026 APN: Date Issued:

Right of Way: 100

**Job Description:** CHARTER COMMUNICATIONS PROPOSES TO AERIAL NEW STRAND 7,232 FT, RISER UP AND DOWN 40 FT, TRENCH 14 FT AND DIRECTIONAL BORE 694 FT TO INSTALL 2" FIBER OPTIC CABLE TO PROVIDE SERVICE TO PARKS MILL RD, PUTNAM COUNTY, BUCKHEAD, GA 30625 INSIDE AND OUTSIDE

THE ROW OF PUTNAM COUNTY, GA

Applicant Name: Charter Spectrum/ Ficoa

Owner: Putnam Co BOC

Address: 117 Putnam Dr.

Communications Address: 117 Putnam Dr
Address: 495 Hawthorne Ave City, State, Zip: Eatonton, Ga 31024

City, State, Zip: Athens, Ga 30606 Phone: 706-485-5826

ny, state, 2p. Auris, da 30000 I none. 700-403-302

Phone: 530-768-4712 Email: putnamboc@putnamcountyga.us Email: Jeffrey.Harris2@charter.com

Fee	Amount	Payment Date	Amount
	Total Fee: \$0.00		Total Paid: \$0.00

Putnam County hereby grants this permit to use the county right-of-way along the above-named road for the above stated purpose.

Permittee agrees to abide by all of the rules and regulations of Putnam County during construction and at all times thereafter.

Permittee shall be responsible for placing the right-of-way in like condition as they found it.

Putnam County may cancel this permit at any time for any reason or no reason and shall not be liable for any damages or costs which shall incur.

This permit does not grant any right, title, or interest in the county right-of-way.

County Official	Date



#### File Attachments for Item:

14. Discussion and possible action concerning GDOT Highway 44 Project (BS)

## GREENE COUNTY BOARD OF COMMISSIONERS

#### COMMISSIONERS

Gary Usry, Chairman Angela W. Deering Jeffery L. Smith Dee Lindsey Ernie Filice



COUNTY MANAGER Byron Lombard

1034 Silver Drive, Suite 201 Greensboro, GA 30642 Phone: 706-453-7716 Fax: 706-453-9555

January 27, 2023

Governor Brian Kemp 206 Washington Street Suite 203, State Capitol Atlanta, GA 30334

RE: State Route 44 Widening Project

Project ID: 0006253 - Greene County

Honorable Governor Kemp,

Please accept this letter as official correspondence from the Greene County Board of Commissioners (hereinafter "Commissioners") in their capacity as the local governing authority for Greene County, Georgia.

The Commissioners have been engaged with the Georgia Department of Transportation (hereinafter "GDOT") for many years on the subject Project (SR44 widening). County representatives have met with GDOT numerous times over the years to discuss the project, review plans, and provide any local knowledge that could influence the design. These meetings have always been productive and beneficial.

The Commissioners, however, do not profess to have an expertise in roadway design and engineering. Instead, the Commissioners engage professional engineers to develop efficient and safe roadway designs to manage traffic. In the end, the ultimate goal is to construct a safe and efficient roadway that will properly manage traffic for the greatest number of years into the future.

The Commissioners are aware of some local efforts seeking to influence and alter the GDOT proposed design for SR44. Recognizing that GDOT utilizes professional engineers in the development of roadway designs, the Commissioners are only supportive of a roadway design that is grounded in proven roadway engineering principles that result in a safe and efficient roadway that operates accordingly for the greatest length of time. Of course, any such design would anticipate and account for future growth.

The Commissioners are familiar with changes and adjustments that have been made to the GDOT design for SR44 since the initial design was introduced some 20+ years ago. The Commissioners are also aware that GDOT will likely continue to "fine tune" the design to account for the current and projected conditions based on analytics. The Commissioners reiterate that the final design should be based on fundamentally sound and proven engineering practices, standards, and principles.

The expressed goal is exponentially more critical considering the significant investment of tax dollars that will be necessary to construct the Project. The Commissioners recognize that the final design will have to serve for many decades to come, thus further supporting the need to design the Project based on sound and proven engineering.

The Commissioners are appreciative of the commitment by GDOT to work with Greene County to include as much landscaping as possible to improve the aesthetics of the constructed roadway. To include raised landscaped medians in the urban section, including landscaping of the proposed round-about at the Linger Longer intersection, will help maintain the character of the area as a special destination in Georgia.

In closing, the only critical influence desired by the Commissioners is to stress the need to construct the SR44 Project as soon as possible. The growth experienced in the last few years, primarily driven by COVID when second homes were permanently converted to full-time homes, has resulted in substantial increases in traffic counts. Add this everyday traffic to the surge traffic generated most of the year due primarily to the appeal of Lake Oconee, along with the continued growth, and the need to expedite construction of the Project is easily realized.

The Commissioners stand ready and available to continue to support GDOT in the final steps to get this Project under construction. As the elected members of the local governing authority, the Commissioners are responsible for ensuring that the best interests of the entire Greene County constituency is facilitated and supported.

Best regards,

Greene County Board of Commissioners

Gary Usry, Chairman

Jeffery L. Smith, Vice-Chairman

Angela Walker Deering

Dee Lindsey

Ernie Filice

cc: Honorable Trey Rhodes, State Representative
Jamie Boswell, State Transportation Board
Russell McMurry, GDOT Commissioner
Jannine Miller, GDOT State Planning Director
Corbett Reynolds, GDOT District Engineer, District 2